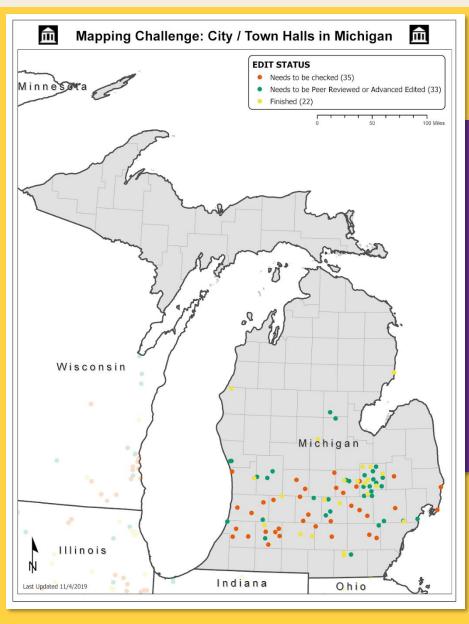


# **Mapping Challenges Updates**



Check out the new <u>TNMCorps Mapping Challenges</u> page for detailed summary results of each challenge.

Be sure to check out our <a href="new mapping">new mapping</a>
<a href="mapping">challenge</a>
focused on city and town halls in
Michigan! This challenge is running
concurrently with another <a href="mapping">mapping</a> challenge
for city/town halls in Ohio and West Virginia.

Thank you to the volunteers who recently participated in our Michigan Lightning Challenges! Ten volunteers edited 764 unique points for our Michigan schools and cemeteries challenges:

Bill Schlatter dcubuia JoanMCameron Mechille naclark05 Peregrine rgaster superlemur Sunny trmosher



#### INSIDE THIS ISSUE

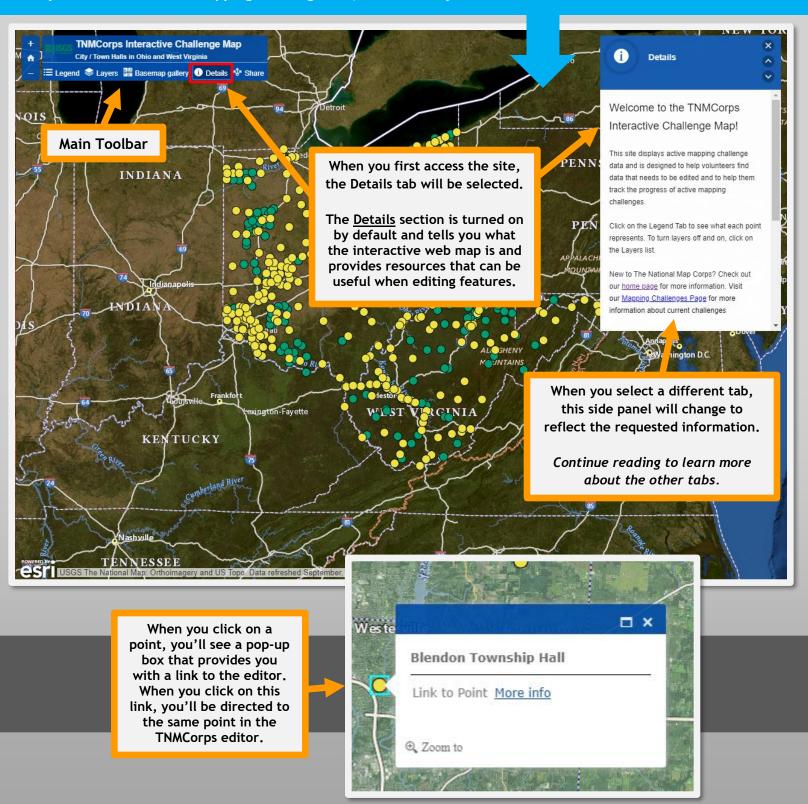
- 1 Mapping Challenges Updates
- 2 New Interactive Challenge Map
- Middle of Nowhere, Center of Everywhere?
- 5 Blast from the Past: Past Newsletter Articles
- 6 American Fact Finder Tutorial
- 8 Happy Holidays!
- 10 Recognition

Page 2 TNMCorps News

# **New Interactive Challenge Map**

We've been hard at work to bring you a new and improved interactive web map for the monthly mapping challenges. The new <u>TNMCorps Interactive Challenge Map</u> is an <u>ArcGIS Online</u> mapping application and while the layout looks a bit different, we hope you will find the new interface easier to use.

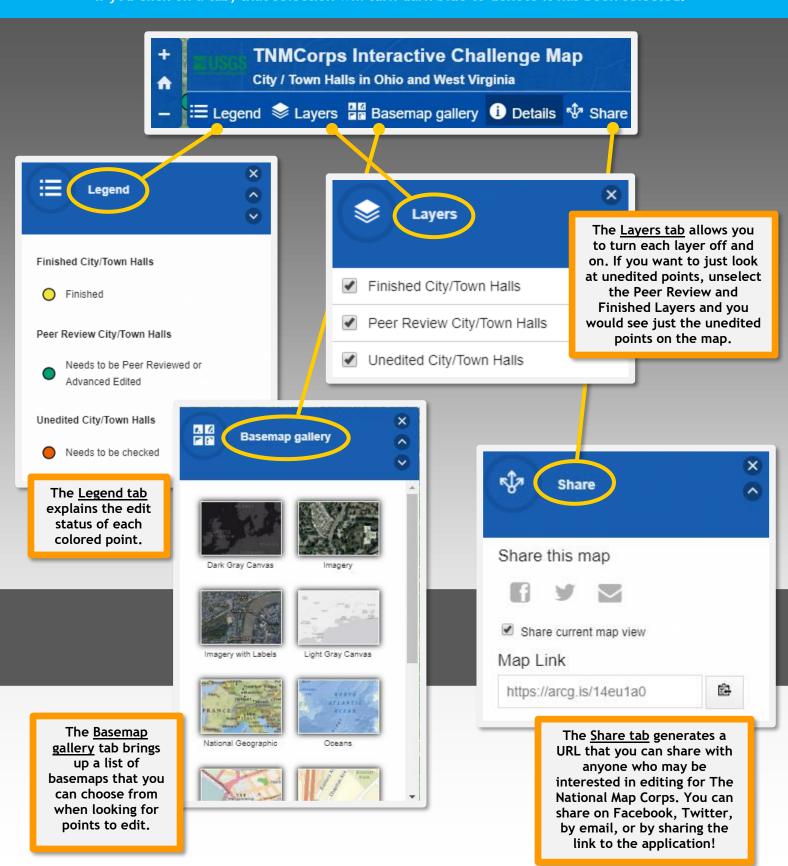
When you first click on the mapping challenge link, this is what you will see.



# **New Interactive Challenge Map (Continued)**

From left to right on the main toolbar you have Legend, Layers, Basemap Gallery, Details, and Sharing capability.

If you click on a tab, that selection will turn dark blue to denote it has been selected.



Page 4 TNMCorps News

## Middle of Nowhere, Center of Everywhere?

As we've mentioned, we sometimes make interesting discoveries while editing data. One such recent discovery was a <u>small monument</u> near Lebanon Kansas marking the <u>geographic center</u> of the contiguous United States, and perhaps Lebanon's main <u>claim to fame</u>. But who determined this and how? Some of you may already know the answer, but it's still a fascinating bit of geographic history!

In <u>1918</u>, a group of scientists from the <u>U.S. Coast and Geodetic Survey</u> decided that figuring out the <u>geographic center</u> of the lower 48 states would be a neat thing to do. But making such a calculation in 1918 wasn't exactly a piece of cake. Since math is hard, the inventive scientists of the U.S. Coast and Geodetic Survey instead took a rather rudimentary and questionably scientific approach: They made a cardboard cutout in the shape of the contiguous United States and balanced this cutout on a pin.

The point at which the cutout balanced on the pin was determined to be the geographic center. As you can imagine, there are a <u>number of issues</u> with such methodology, mainly that the earth isn't flat, shorelines change, and topography hadn't been accounted for. Nevertheless, in 1941, the <u>Lebanon Hub Club</u> decided to erect a monument commemorating this discovery. Since the U.S. Coast and Geodetic Survey's original estimation placed the center on a privately-owned hog farm, the monument was instead built about a half mile away as a convenient roadside attraction.



And then...

http://www.kansastravel.org/geographicalcenter.htm

In 1959 Alaska and Hawaii joined the Union, which meant Lebanon Kansas was about to get some competition. The geographic center of the now 50 United States was resurveyed and estimated to be about 500 miles northwest of Lebanon near Belle Fourche, South Dakota. And since no small town would resist capitalizing on such notoriety, Belle Fourche also built its own geographic-center-of-the-United-States monument.





# Blast from the Past: Past Newsletter Articles

Have you ever enjoyed perusing through an old photo album while relishing memories? Doing so is often enlightening because it puts into perspective how far you've come, or how much you've changed! TNMCorps did something similar earlier this year while migrating all of our newsletters to a new platform (check it out <a href="here">here</a>). In doing so, we got to comb through each article that TNMCorps has written. Here are some of our favorites:

# ing so, we got to comb through each article that TNMCorps ha ome of our favorites: TNMCorps in History

- o Did you know that TNMCorps was once titled <u>Earth Science Corps</u>?
- o Here's an article announcing the launch of our current editor
- o TNMCorps once partnered with FEMA during its Collaboration in a Disaster: TNMCorps-ER project

#### **Volunteer Contributions**

o Volunteers reach 100k, 200k, 300k, and 400k points

#### **Tiered Editing and User Roles**

Here are some articles describing our tiered editing roles: <u>Peer Reviewer</u> and <u>Advanced Editor</u>, an overview of a point's border colors, and why points created by a Peer Reviewer turn green (not blue)

#### Tips and Tricks

- o Tips and tricks for <u>Post Offices</u>, <u>Moving vs. Deleting Points</u>, <u>Amish Schools</u>, and <u>Technical Community</u> Colleges vs. Trade Schools.
- o This article provides insight on <u>How to spot an Authoritative Resource</u>
- USGS Historical Topographic Maps are another helpful tool available to volunteers.

#### We also asked each of our team members what their favorite past newsletter article is:

My favorite article has to be <u>"Taking a Bite out of History: Hinsdale County Courthouse"</u> from the <u>May 2018 newsletter</u>. This article was a bit of a departure from our usual content, but it was fun to write and serves as a reminder that the features we collect aren't just dots on a map. Many of them have fascinating histories, and all of them play important roles in our communities!

My favorite articles tend to be those submitted by our volunteers, and articles profiling interesting places and things people have found while editing. Although it isn't very far in the past, one of my favorite articles is "(P)awesome TNMCorps Members" from our September 2019 newsletter. As a huge animal-lover, I was thrilled to hear that we have some pooches sleuthing out cemeteries in Rhode Island. Although we are quite familiar with Cgibson's terrific contributions to TNMCorps, we were previously unaware of the furry assistants.

My favorite article is titled "Words From The Wise". Written by our longtime volunteer, moletrapper, this article was featured in our June 2016 newsletter. I love hearing from editors about what they are learning and what they are doing to make editing easier. In this article, moletrapper mentions that the best information for confirming school points would come from three sources. First the school website itself, second the school district, and lastly the state department of education. These are good things to remember when editing school feature types!

Page 6 TNMCorps News

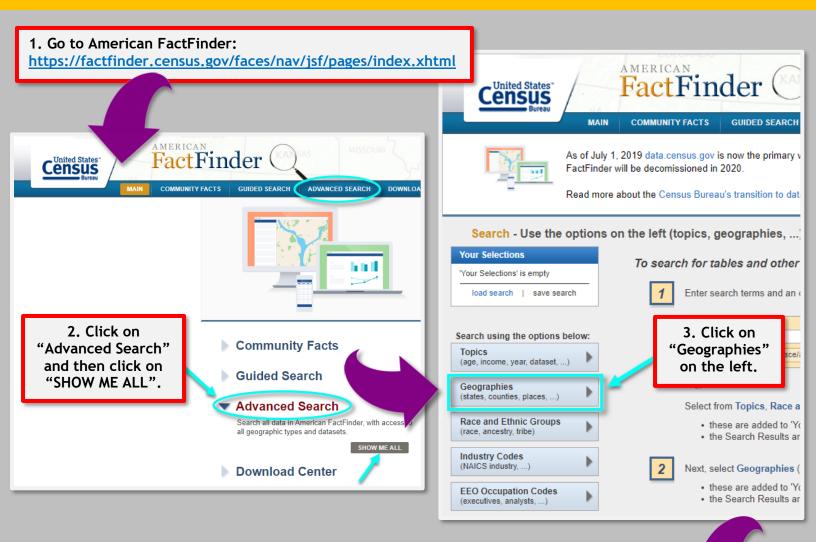
### **American Fact Finder Tutorial**

City and town halls have been gaining a lot of momentum lately for TNMCorps, which is awesome because the USGS has started adding these features to our US Topo revisions. Since we started with very little seed data, we need our volunteers to help us collect these features!

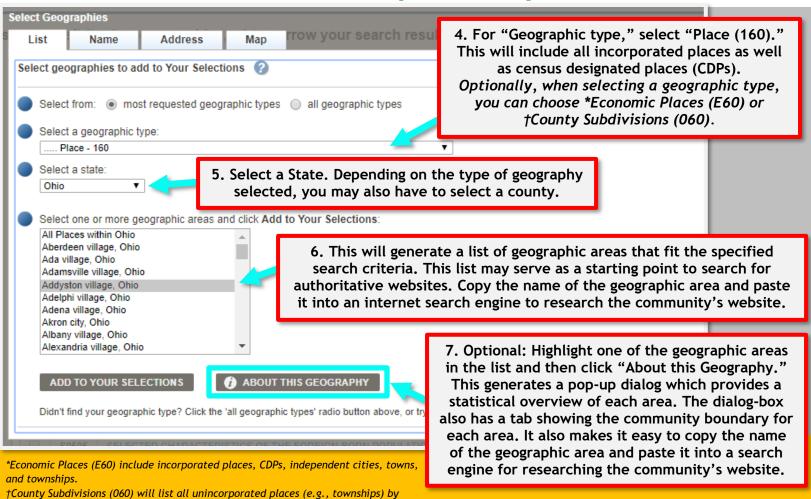
When it comes to identifying which cities, villages, and/or townships exist in a state, there are several sources available. Some of the more reliable sources come from governing entities such as a state's official website. Each time TNMCorps launches a challenge for city/town halls, we try to provide our volunteers with a list of these resources as a starting point.

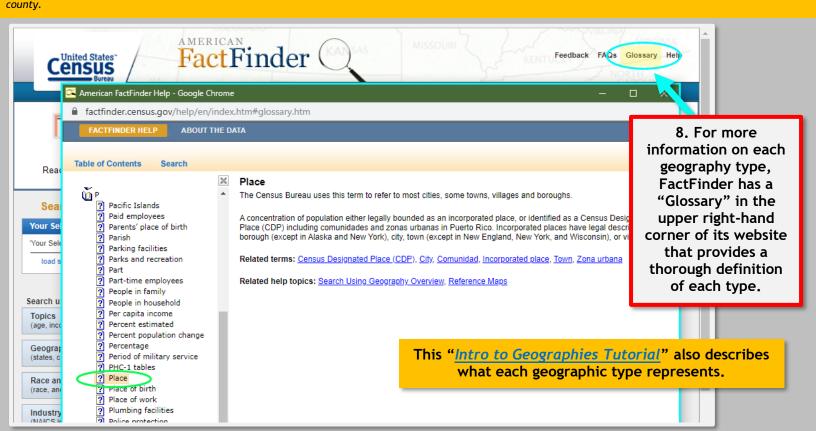
Another source we like to use for identifying governing entities in each state is the Census Bureau's <u>American FactFinder</u>. To conduct their decennial counts, the Census Bureau thoroughly researches all the communities in each state and categorizes them into different types of geography. TNMCorps volunteers can use these geographies to 1) identify which governing entities exist in a state and 2) serve as a list of communities to research.

Here is a quick overview of how to use American FactFinder to research community websites:



# **American Fact Finder Tutorial (Continued)**





Page 8 TNMCorps News

# **Happy Holidays!**



# Have a story or photo you'd like to share?

We want them! This could be anything from a photo of you verifying a structure or an interesting story that you discovered while editing.

Photos, graphics, and stories may be used in future news releases and social media posts. All materials submitted become part of the "public domain," and can be used by USGS in the future unless otherwise specified.

Please email them to nationalmapcorps@usgs.gov



# **New Recognition Category Members**



**Squadron of Biplane Spectators** (6000-6999)



Ring of Reconnaissance Rocketeers (5000-5999)



Family of Floating Photogrammetrists (3000-3999)



Flock of Winged Witnesses (4000-4999)

genovt



Theodolite Assemblage (2000-2999)



Alidade Alliance (1000-1999)

Old Dad



Stadia Board Society (500-999)

- JoanMCameron
- Vy Phan Tuong Le



Circle of the Surveyor's Compass (200-499)

- **JoanMCameron**
- yyhu0202
- Vy Phan Tuong Le
- rgaster



Pedometer Posse (100-199) ---

- JoanMCameron
- alex\_frese
- yyhu0202
- Vy Phan Tuong Le
- jadams007
- rgaster
- StephanieSmith
- mapChica



Society of the Steel Tape (50-99) -----

- JoanMCameron
- MYuchniuk
- yyhu0202
- jluckhardt
- rgaster
- JS126
- Vy Phan Tuong Le
- JB1301
- mapChica
- dcubuia
- Vexillophile
- **DevOpp**
- **EMWOODWARD**



Order of the Surveyor's Chain (25-49)

- DevOpp
- JoanMCameron
- MYuchniuk
- vvhu0202
- Cesar B Otavalo
- Daniel Haskins
- alex\_frese
- Vy Phan Tuong Le
- iflye
- dcubuia
- Corp Of Discovery
- heidimarie
- mapChica
- JB1301

- ScottMc
- Vexillophile
- Anton Guo
- JS126
- Sunny
- kenny.buckenmeyer

CONTACT US AT: nationalmapcorps@usgs.gov for suggestions, questions, additions to the next newsletter, or if you would like to be removed from the email list.